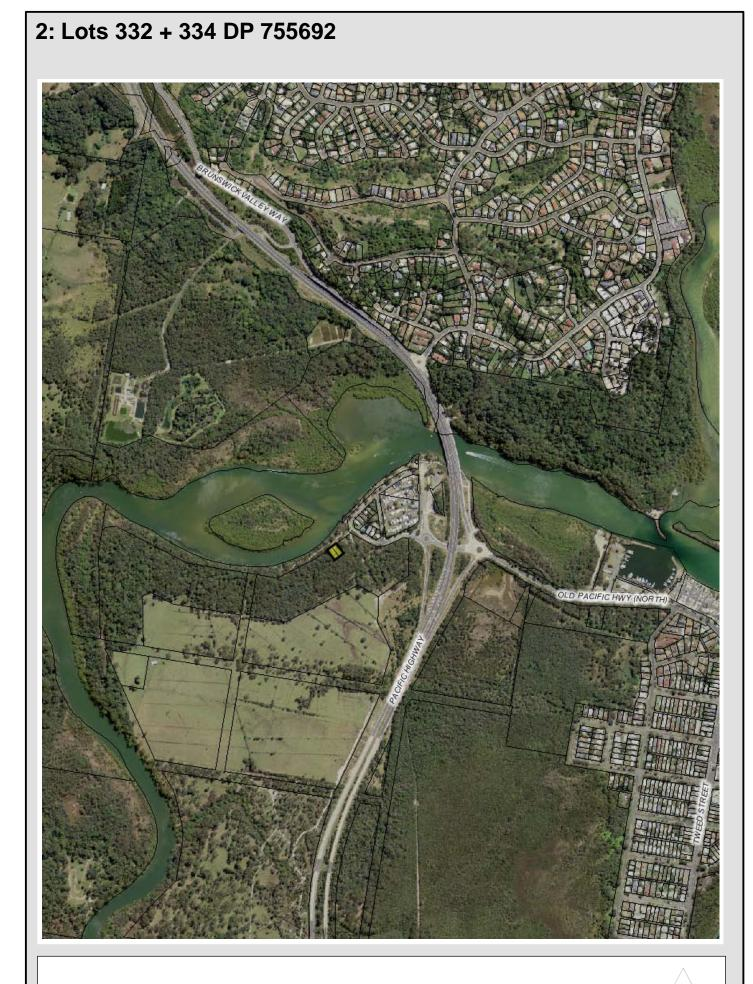


Disclaimer : While all reasonable care has been taken to ensure the information contained on this map is up to date and accurate, no warranty is given that the information contained on this map is free from error or omission. Any reliance placed on such information shall be at the sole risk of the user. Please verify the accuracy of the information prior to using it. Note : The information more than any is a copyright of the Byron Shire Council and the NSW Department of Lands.

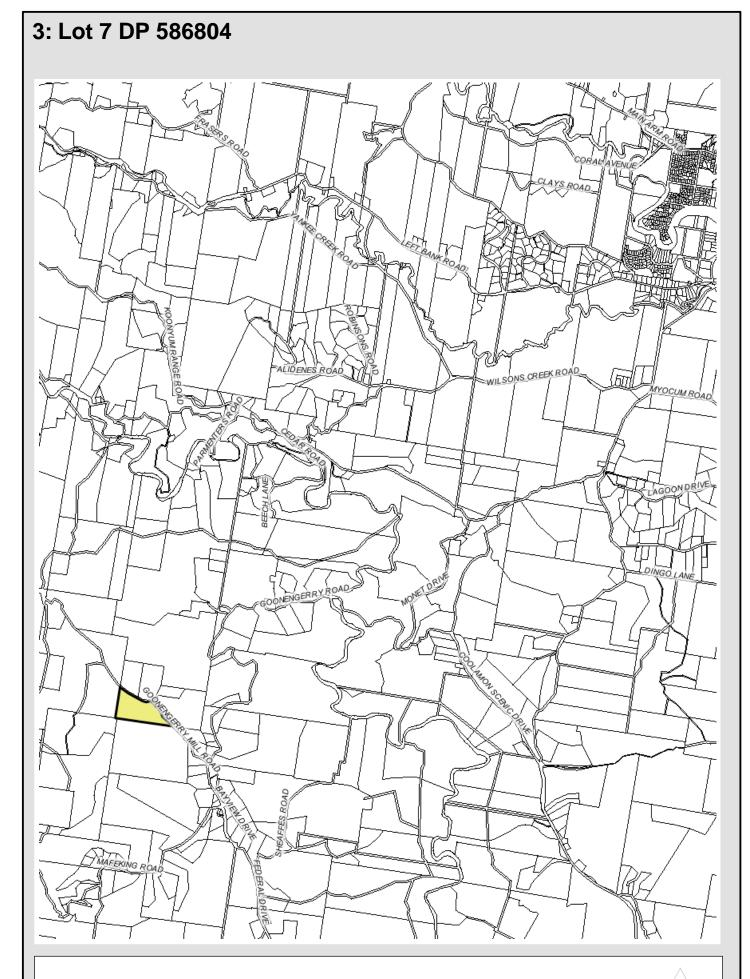
S	7 रे		
Metres	2,000	4,000	
(Sc	12/04/2010		



P THE CONTENT

Disclaimer : While all reasonable care has been taken to ensure the information contained on this map is up to date and accurate, no warranty is given that the information contained on this map is free from error or omission. Any reliance placed on such information shall be at the sole risk of the user. Please verify the accuracy of the information prior to using it. Note : The information any no no this map is a copyright of the Byron Shire Council and the NSW Department of Lands.

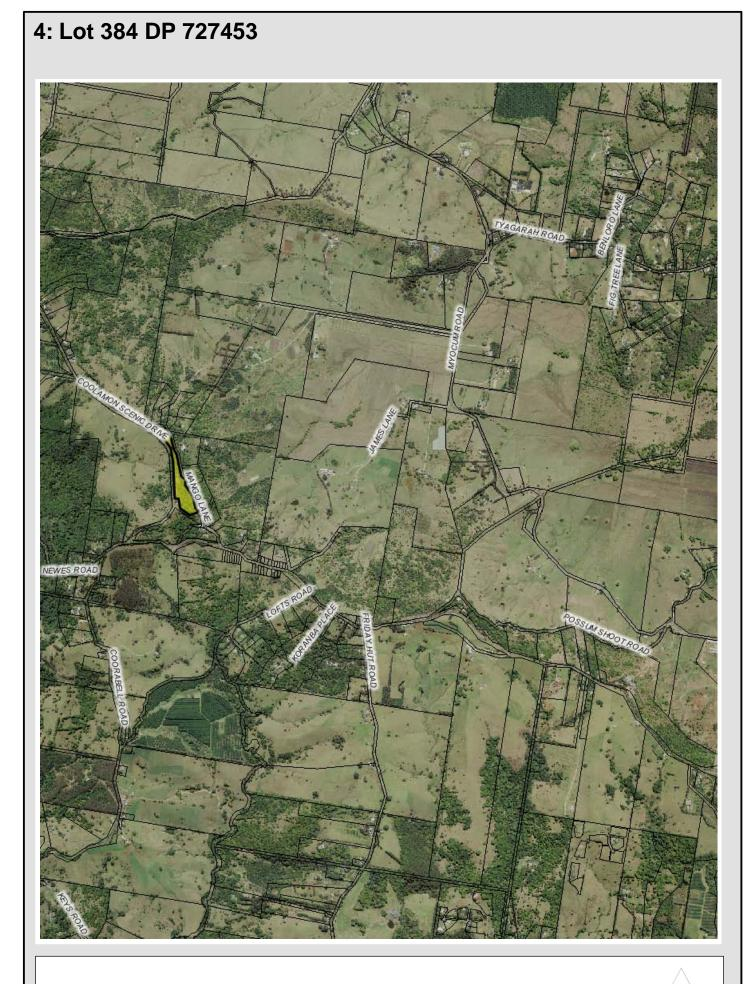




R TITICOTTCI

Disclaimer : While all reasonable care has been taken to ensure the information contained on this map is up to date and accurate, no warranty is given that the information contained on this map is free from error or omission. Any reliance placed on such information shall be at the sole risk of the user. Please verify the accuracy of the information prior to using it. Note : The information prior to using it. Note : The information on this map is a copyright of the Byron Shire Council and the NSW Department of Lands.

Scale = 1:40,693			$\frac{1}{7}$
Metres	1,000	2,000	
(Sca	12/04/2010		

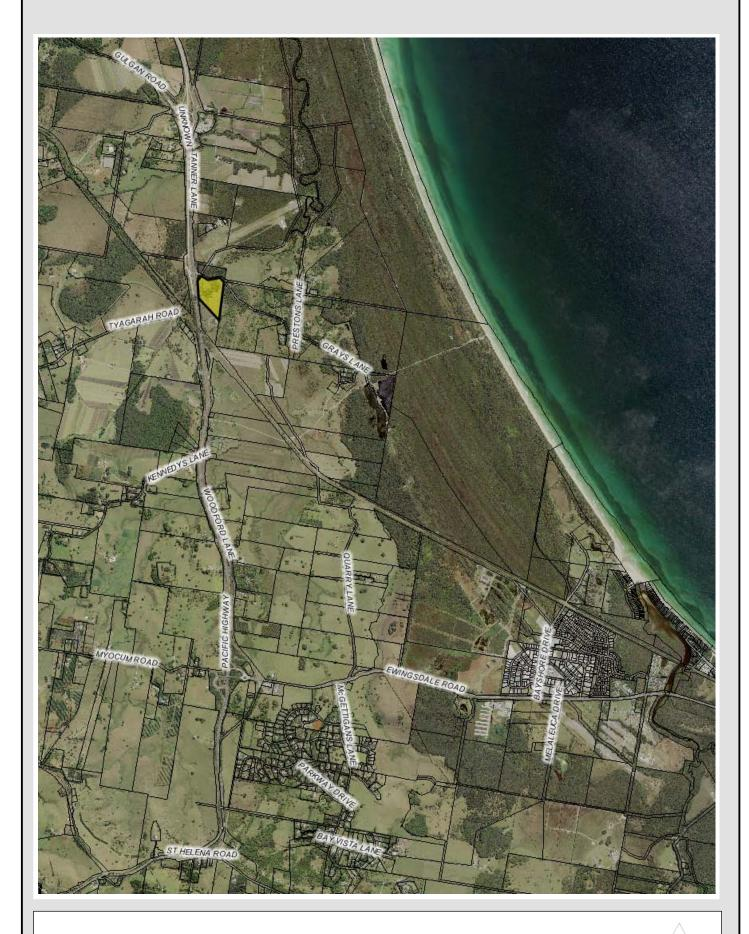


STITICO PTCI

Disclaimer : While all reasonable care has been taken to ensure the information contained on this map is up to date and accurate, no warranty is given that the information contained on this map is free from error or omission. Any reliance placed on such information shall be at the sole risk of the user. Please verify the accuracy of the information prior to using it. Note : The information prior to using it. Note : The information and the map is a copyright of the Byron Shire Council and the NSW Department of Lands.

_	Scale = 1	1:27,238		7 रे
Metres	500	1,000	1,500	
(Scale correct at A4 size)				12/04/2010

5: Lot 1 DP 722429





Disclaimer : While all reasonable care has been taken to ensure the information contained on this map is up to date and accurate, no warranty is given that the information contained on this map is free from error or omission. Any reliance placed on such information shall be at the sole risk of the user. Please verify the accuracy of the information prior to using it. Note : The information prior to using it. Note : The information shown on this map is a copyright of the Byron Shire Council and the NSW Department of Lands.





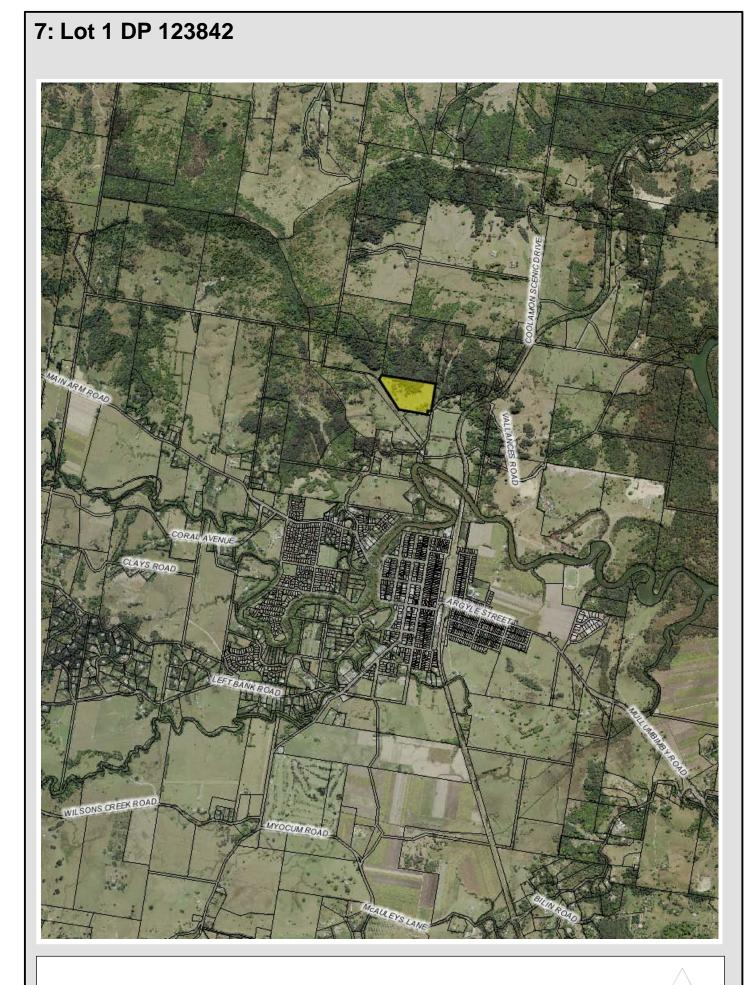


Disclaimer : While all reasonable care has been taken to ensure the information contained on this map is up to date and accurate, no warranty is given that the information contained on this map is free from error or omission. Any reliance placed on such information shall be at the sole risk of the user. Please verify the accuracy of the information prior to using it. Note : The information prior to using it. Note : The information shown on this map is a copyright of the Byron Shire Council and the NSW Department of Lands.

Sca	7		
Metres	500	1,000	
	o correct of A		



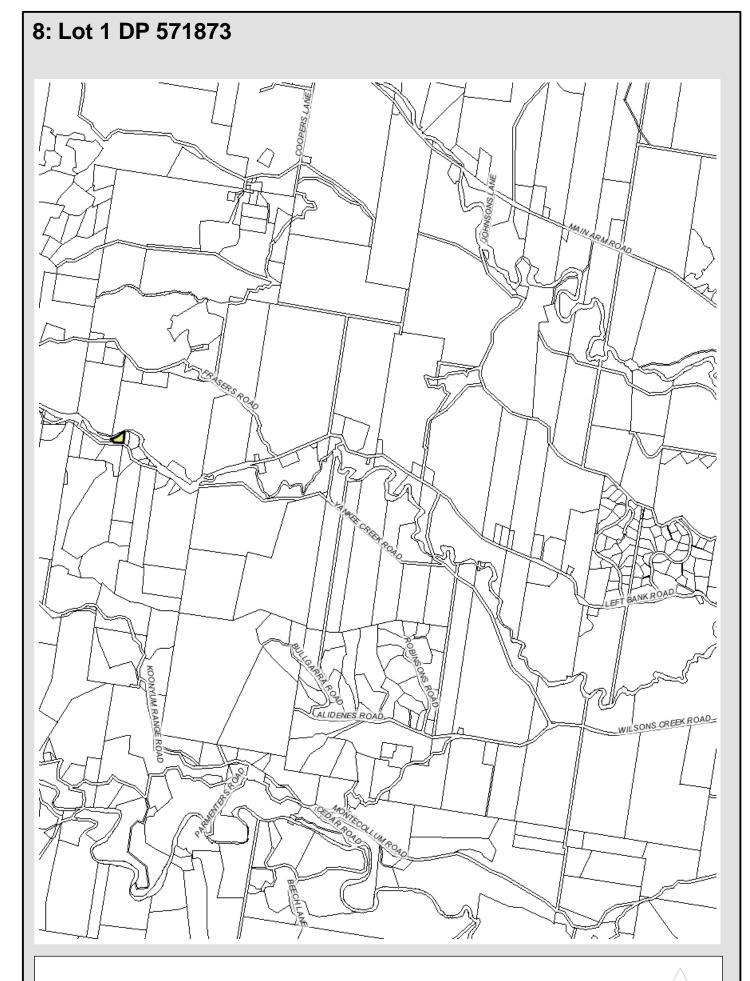
(Scale correct at A4 size)





Disclaimer : While all reasonable care has been taken to ensure the information contained on this map is up to date and accurate, no warranty is given that the information contained on this map is free from error or or mission. Any reliance placed on such information shall be at the sole risk of the user. Please verify the accuracy of the information prior to using it. Note : The information portion using is a copyright of the Byron Shire Council and the NSW Department of Lands.





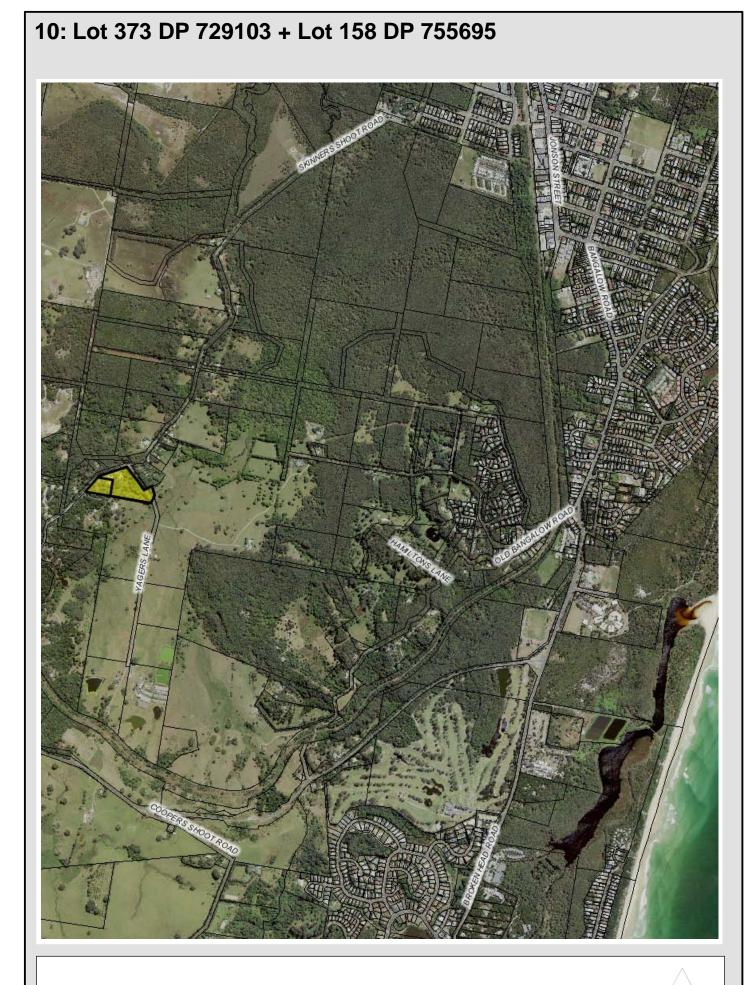
Disclaimer : While all reasonable care has been taken to ensure the information contained on this map is up to date and accurate, no warranty is given that the information contained on this map is free from error or or mission. Any reliance placed on such information shall be at the sole risk of the user. Please verify the accuracy of the information prior to using it. Note : The information portion using is a copyright of the Byron Shire Council and the NSW Department of Lands.

Scale = 1:28,575				7 7
Metres	500	1,000	1,500	
(Scale corr	∋)	12/04/2010	



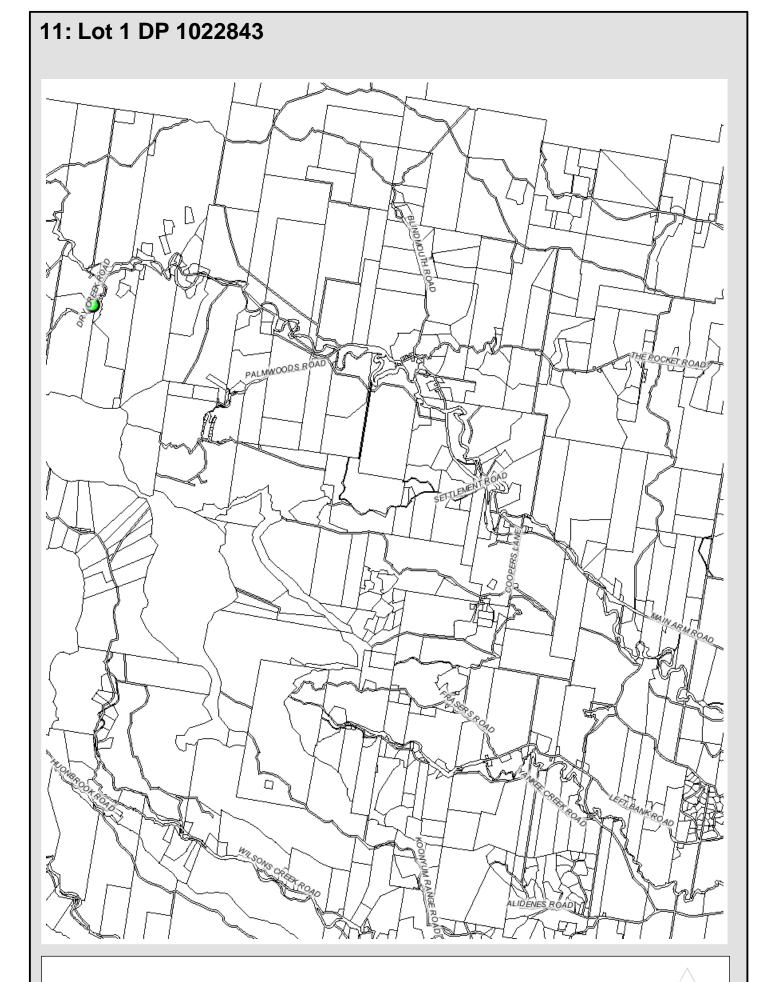
Disclaimer : While all reasonable care has been taken to ensure the information contained on this map is up to date and accurate, no warranty is given that the information contained on this map is free from error or omission. Any reliance placed on such information shall be at the sole risk of the user. Please verify the accuracy of the information prior to using it. Note : The information prior to using it. Note : The information on this map is a copyright of the Byron Shire Council and the NSW Department of Lands.

Scal	e = 1:19,3	36	7 रे
Metres 250	500	750 1,000	
(Scale	correct at	A4 size)	12/04/2010



Disclaimer : While all reasonable care has been taken to ensure the information contained on this map is up to date and accurate, no warranty is given that the information contained on this map is free from error or omission. Any reliance placed on such information shall be at the sole risk of the user. Please verify the accuracy of the information prior to using it. Note : The information any no no this map is a copyright of the Byron Shire Council and the NSW Department of Lands.





R I I I CO PECIN

Disclaimer : While all reasonable care has been taken to ensure the information contained on this map is up to date and accurate, no warranty is given that the information contained on this map is free from error or omission. Any reliance placed on such information shall be at the sole risk of the user. Please verify the accuracy of the information prior to using it. Note : The information prior to using it. Note : The information on this map is a copyright of the Byron Shire Council and the NSW Department of Lands.

Scale = 1:49,613			7 रे
Metres	1,000	2,000	
(Scale	e correct at A	A4 size)	12/04/2010

12: Lot 8 DP 571588

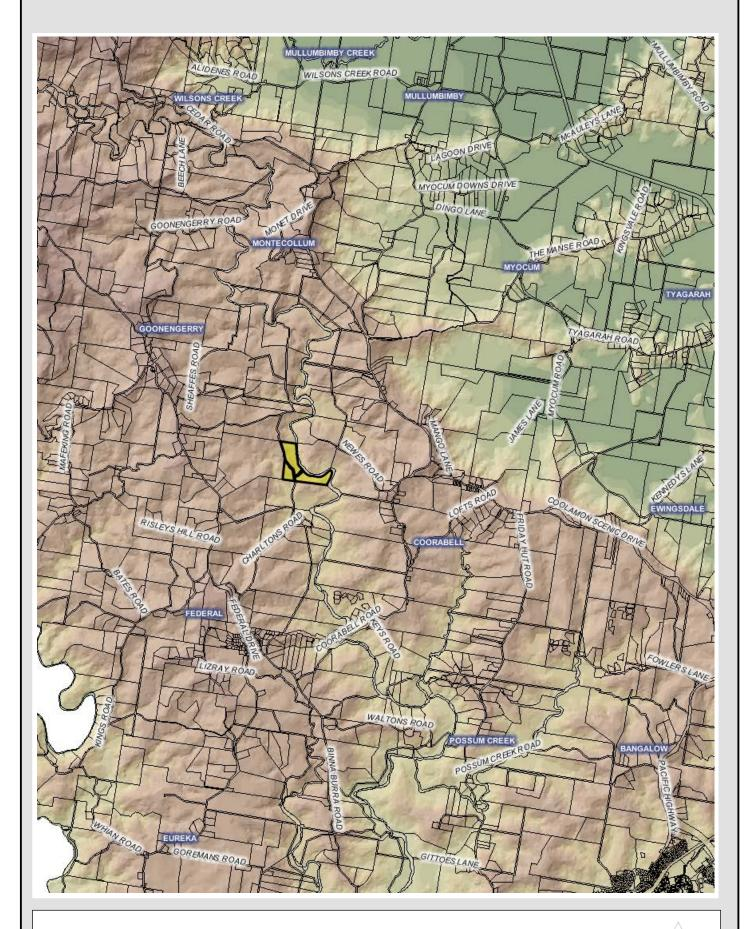




Disclaimer : While all reasonable care has been taken to ensure the information contained on this map is up to date and accurate, no warranty is given that the information contained on this map is free from error or omission. Any reliance placed on such information shall be at the sole risk of the user. Please verify the accuracy of the information prior to using it. Note : The information prior to using it. Note : The information shown on this map is a copyright of the Byron Shire Council and the NSW Department of Lands.

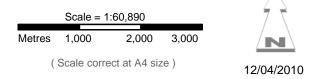


13: Lot 1 DP 123289





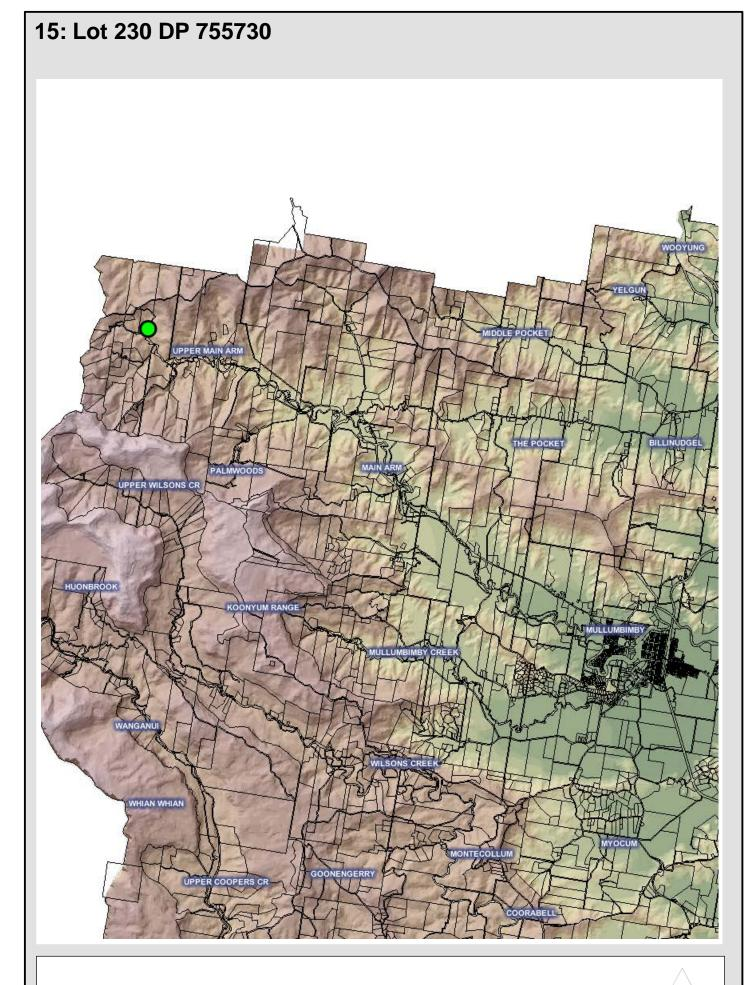
Disclaimer : While all reasonable care has been taken to ensure the information contained on this map is up to date and accurate, no warranty is given that the information contained on this map is free from error or omission. Any reliance placed on such information shall be at the sole risk of the user. Please verify the accuracy of the information prior to using it. Note : The information prior to using it. Note : The information shown on this map is a copyright of the Byron Shire Council and the NSW Department of Lands.



14: Lot 5 DP 580915 the TUTT III LAYS ROAD 刀开 WILSONS CREEK ROAD

Disclaimer : While all reasonable care has been taken to ensure the information contained on this map is up to date and accurate, no warranty is given that the information contained on this map is free from error or or mission. Any reliance placed on such information shall be at the sole risk of the user. Please verify the accuracy of the information prior to using it. Note : The information portion using is a copyright of the Byron Shire Council and the NSW Department of Lands.

Scale = 1:18,611					7 रे
Metres	250	500	750	1,000	
	(Scale co	orrect at A4	size)		12/04/2010



B y r o r r r co v r r r r Disclaimer : While all reasonable care has been taken to ensure the information contained on this map is up to date and accurate, no warranty is given that the information contained on this map is free from error or or mission. Any reliance placed on such information shall be at the sole risk of the user. Please verify the accuracy of the information prior to using it. Note : The information portion using is a copyright of the Byron Shire Council and the NSW Department of Lands.

Scale = 1:84,559			7 7
Metres	2,000	4,000	
(Sca	ale correct at A4	12/04/2010	